


Welcome and opening remarks by the Chairman and members of the Board of Directors

Agenda Item #1


June 28, 2017



Opportunity for public comment

Agenda Item #2


June 28, 2017



Consent Agenda

Agenda Item #3


June 28, 2017



Regular Items

Agenda Items #4-12

June 28, 2017




Approve the minutes from the May 31, 2017 Regular Board meeting

Agenda Item #4

Geoff Petrov, General Counsel

June 28, 2017




Accept the financial statements for May 2017

Agenda Item #5

Mary Temple, Controller

June 28, 2017




Discuss and adopt the 2018 Operating Budget

Agenda Item #6

Mary Temple, Controller

June 28, 2017




Approve a Personal Services Agreement with Neal Spelce for Communications Support Services

Agenda Item #7

Dee Anne Heath, Director of External Affairs

June 28, 2017




Approve the Southern States Interoperability Agreement that allows for toll interoperability with the Florida Department of Transportation and other Southern States Tollways

Agenda Item #8

Tim Reilly, Director of Operations

June 28, 2017




Recognize IBTTA's efforts to promote national toll interoperability

Agenda Item #9

Mike Heiligenstein, Executive Director

June 28, 2017




Discuss and consider entering into an agreement with Google to participate in Waze Connected Citizens Program

Agenda Item #10

Greg Mack, Assistant Director of IT and Toll Systems

June 28, 2017





The Waze Connected Citizens Program (CCP) is a free, two-way data exchange empowering municipal decisions to achieve concrete community impact.

Launched in October 2014 with 10 city partners, the program has expanded to more than 63 partners including city, state and country government agencies, nonprofits and first responders.

WAZE provides real-time, anonymous, proprietary incident and slow-down information directly from the source: drivers themselves PARTNERS provide real-time and advance information on government-reported construction, crash and road closure data



Waze Connected Citizen Program



- Hosted by Waze / Google
- Established two years ago
- 125+ City, DOT, MPO, private-sector participants
- International scope
- No cost to participate

Data Exchange



Send to Waze

Planned road closures

Special events

Unusual incidents

Severe crashes with lane closures

Weather-related closures

Receive from Waze

Roadway incidents

Crashes

Stopped vehicles

Objects on road


Traffic congestion

Authorize the Executive Director to negotiate and execute an Advance Funding Agreement (AFA) with the Texas Department of Transportation for the Manor Expressway (290E) Phase III Project

Agenda Item #11

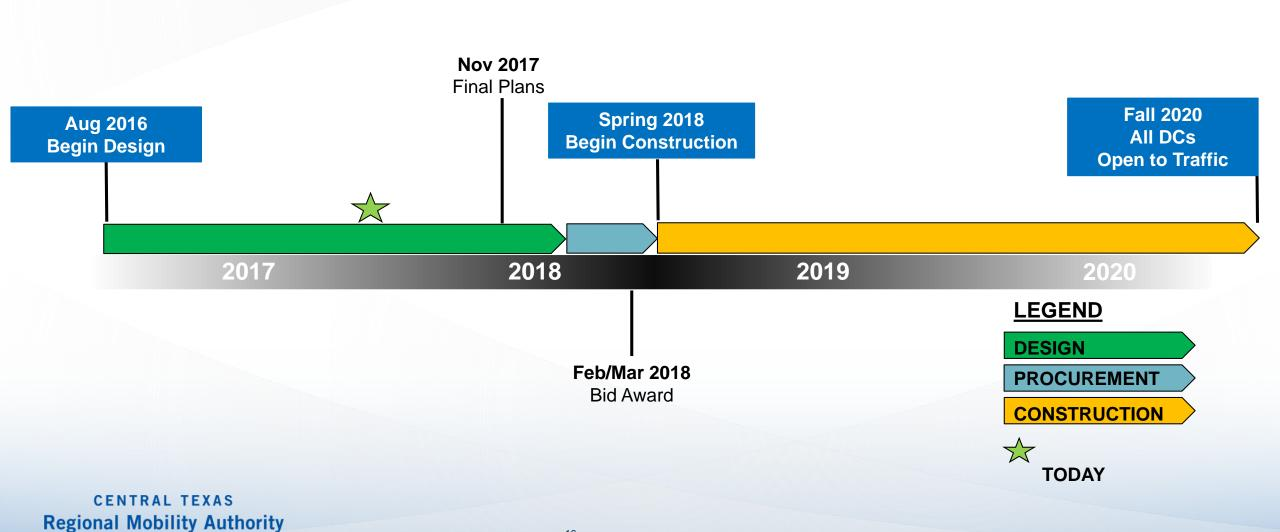
Justin Word, P.E., Director of Engineering

June 28, 2017



Project Schedule





16





Advance Funding Agreement (AFA)

Defines Funding Requirements and Responsibilities between Mobility Authority and TxDOT

- Continue Project Development/Construction
- TxDOT to Reimburse Mobility Authority for East to South Direct Connectors (ESDC) on their behalf (estimated to be \$41.1 MM)
- TxDOT assumes ESDC Final Maintenance

Action

Authorize Negotiation and Execution of AFA




Authorize the Executive Director to negotiate and execute an Advance Funding Agreement (AFA) with the Texas Department of Transportation for the 183 North Project

Agenda Item #12

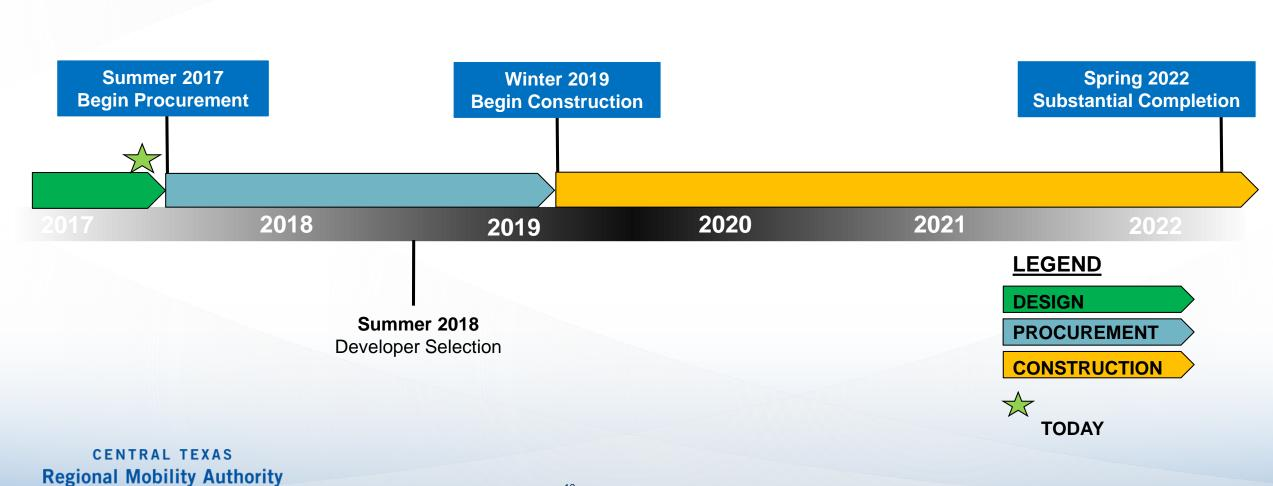
Justin Word, P.E., Director of Engineering

June 28, 2017



183 North Project Schedule





183 North Project Advance Funding Agreement



Project Description

- Two Express Lanes in each direction and widening of the existing US 183 as required to bring the total number of lanes to four in each direction
- New shared use-paths, new sidewalks, and cross-street connections
- Approximately 13-miles in length, including all transitions

Advance Funding Agreement outlines agency roles

- Mobility Authority
 - Develop, finance, construct, operate, and maintain new Express Lanes
 - Utilize TxDOT funds (estimated \$120M) for non-tolled elements

TxDOT


- Provide in-kind services
- Review procurement, design, and environmental documents

Legend - US 183N Toll Toll Gantry General Purpose Lanes Designated Access Poi

Briefings and Reports

Agenda Items #13-15

June 28, 2017




Monthly Briefing on the MoPac Improvement Project

Agenda Item #13

Steve Pustelnyk, Director of Community Relations

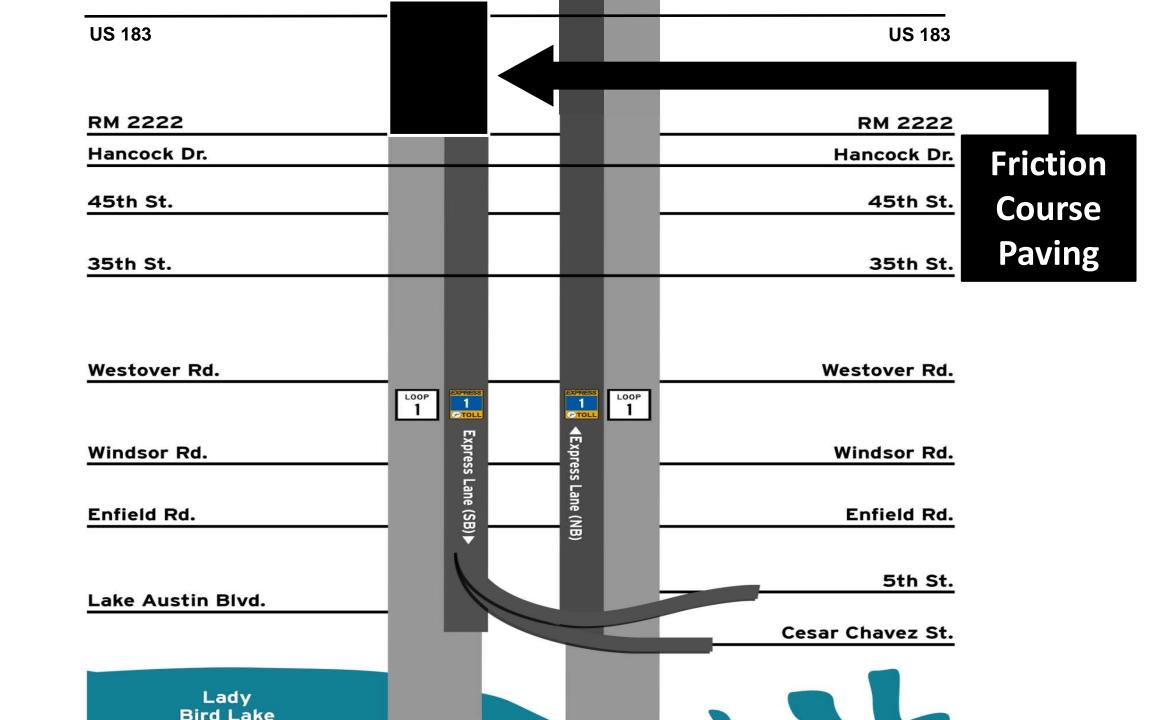
June 28, 2017



Construction Progress

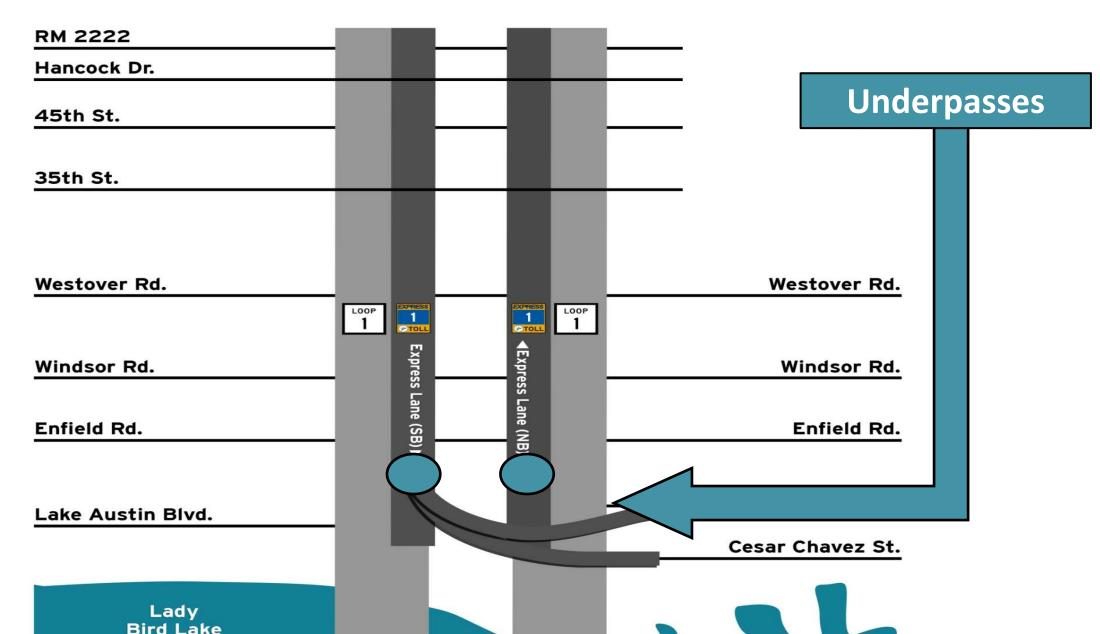










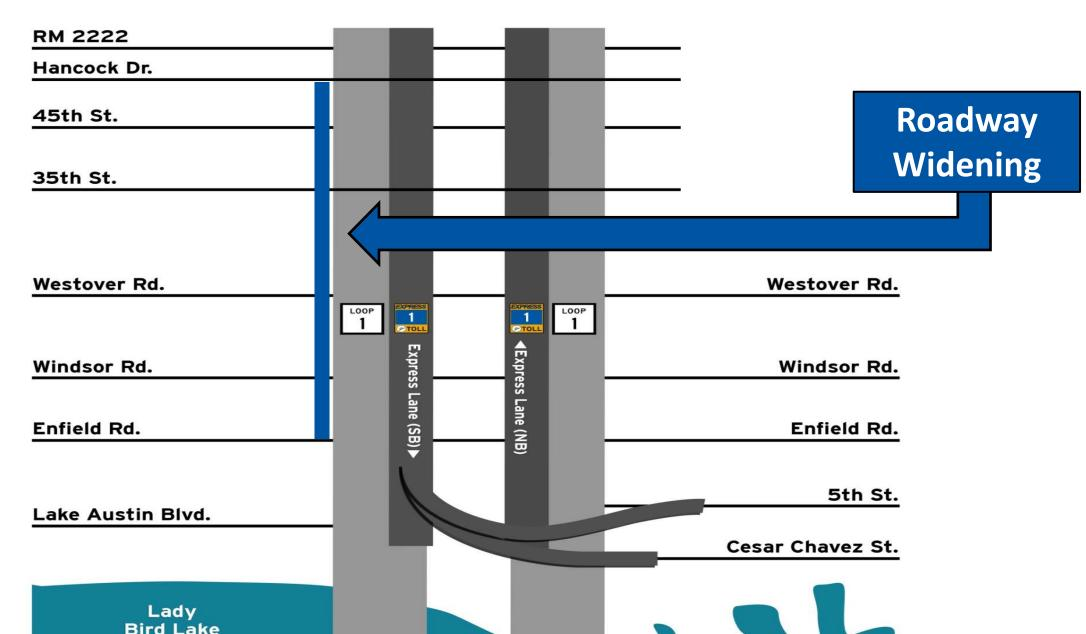








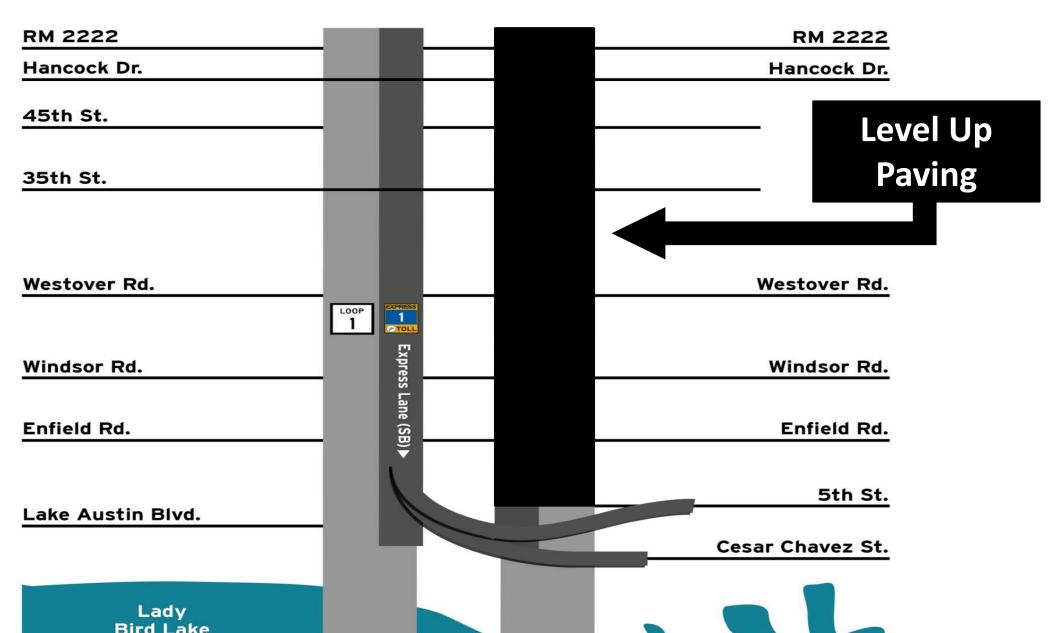






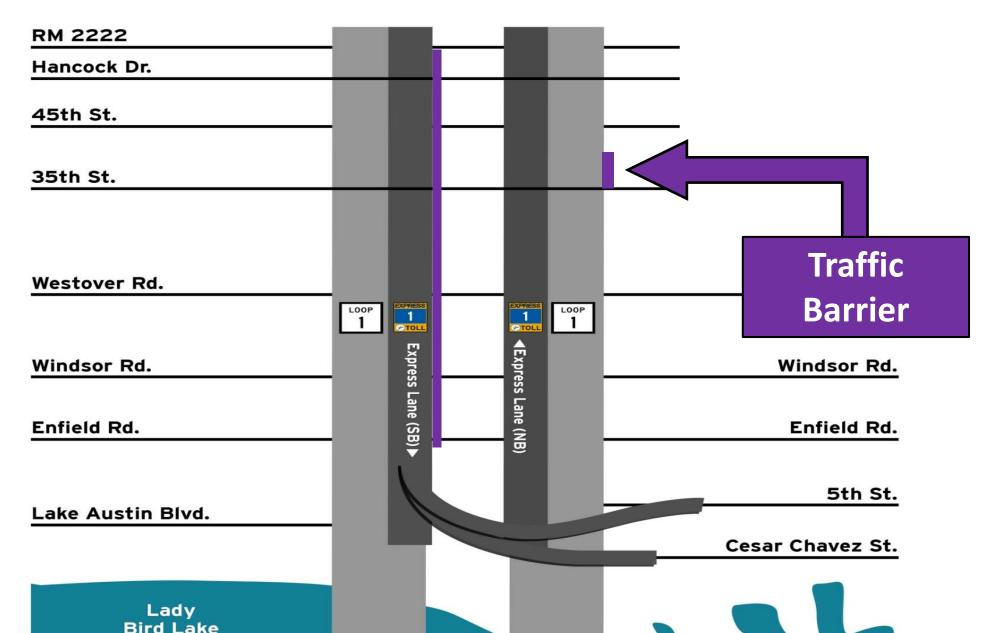











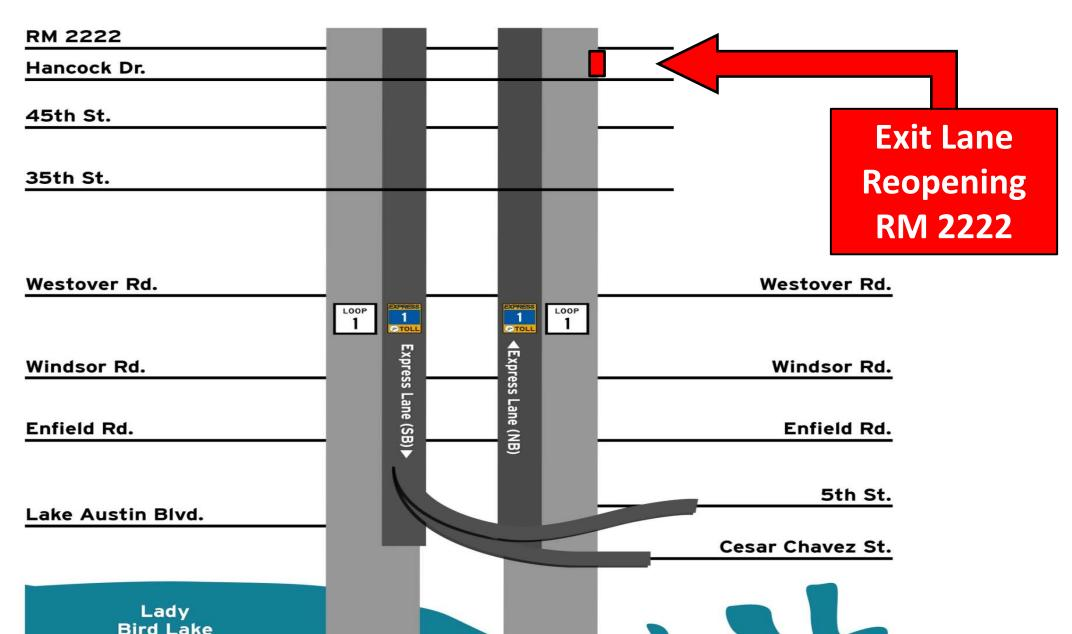








Section 3 & 4 – Cesar Chavez to RM 2222





Milestones




- Southbound US 183 to RM 2222
 - finish friction course paving
- Northbound auxiliary lane from 35th Street to 45th Street
 - reopen to traffic
- Southbound RM 2222 to Cesar Chavez Street
 - begin milling and level up paving
- Northbound Cesar Chavez Street to RM 2222
 - begin friction course paving

A. Status of current and upcoming procurements

Agenda Item #14A

Mike Heiligenstein, Executive Director

June 28, 2017



Status of Current and Upcoming Procurements




Projects	Start of Procurement
Pay By Mail, Violations Processing, Collections and Customer Services - Vendor Best Value	Ongoing
MoPac Improvement Project - Supplemental Improvements - Construction, Low Bid	Aug-Sep 2017
General Engineering Consultant	July 2017
290/130 Direct Connectors Project – Construction Engineering Inspection	Aug-Sep 2017
290/130 Direct Connectors Project – Construction, Low Bid	Jan 2018
183 North – Construction, Design-Build Best Value	July-Aug 2017

Executive Director's Report B. Introduction of new employee

Agenda Item #14B

Mike Heiligenstein, Executive Director

June 28, 2017




CapMetro Update on Project Connect

Agenda Item #15

Joe Clemens, Capital Metro Senior Planner

June 28, 2017





PROJECT CONNECT OVERVIEW

What is Project Connect?



- Central TX regionally adopted High-Capacity Transit Plan (2012)
 - -Transit Working Group
 - City of Austin
 - City of Round Rock
 - Bastrop County
 - Travis County
 - Hays County
 - Texas Facility Commission
 - Real Estate Council of Austin
 - SETON Family of Hospitals
 - Chamber of Commerce
 - University of Texas
 - Downtown Austin Alliance



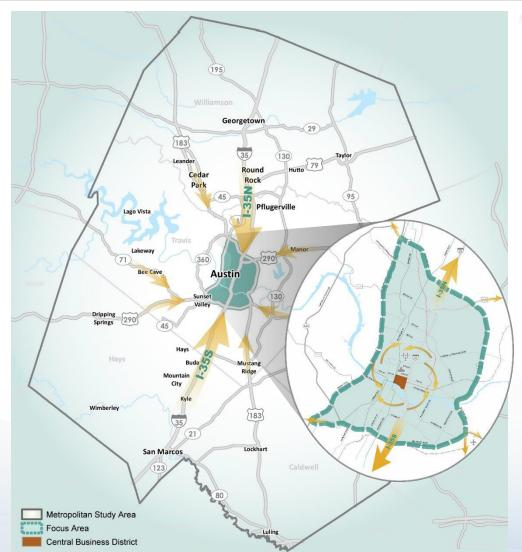


What are we doing?

Refine Project Connect Plan

Why?

 Select high-capacity transit solutions for travel into, out of, & within central Austin from surrounding metro region

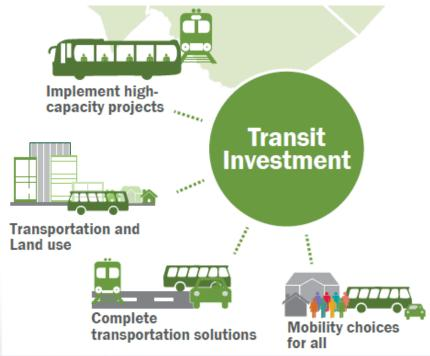


Purpose & Needs



• The Purpose of Project Connect is to improve existing high-capacity transit and develop new high-capacity transit that provide efficient travel options to, from, and within Central Austin from the surrounding region.

- The Needs (Problems) to be addressed by Project Connect:
 - Explosive growth
 - Limited ability to build more roads
 - Issues of affordability / cost of living
 - Implement a regional transit system





Phased Approach to Project Development

Phase 1 BIG IDEAS, BOLD STARTS

(Mar '16 – April '17)

IDENTIFY Top Performing Projects & Corridors

- Mode neutral
- Narrow Project & Corridor lists
- Set the stage for detailed analysis

Phase 2 REAL SOLUTIONS FOR REAL PROBLEMS (May '17 – Apr '18)

DETAILED ANALYSIS of Projects & Corridors

 Options for the mode, alignment, termini and potential station locations.

Phase 3 PATH TO IMPLEMENTATION (May '18 – Oct '18)

SELECT Locally Preferred Alternatives (LPAs)Advanced planning / NEPA (if necessary)

 FTA Project Development Application -local funding and policy adoption

CENTRAL

Regional Mobility Authority



PHASE 1 PROCESS

Phase 1 Process



Review of Regis

Previous
Transportation
Studies

High-Capacity
Transit
Recommendations

Project Connect

Draft Investment Corridors

Draft Enhancement Projects

Regional Mobility Authority



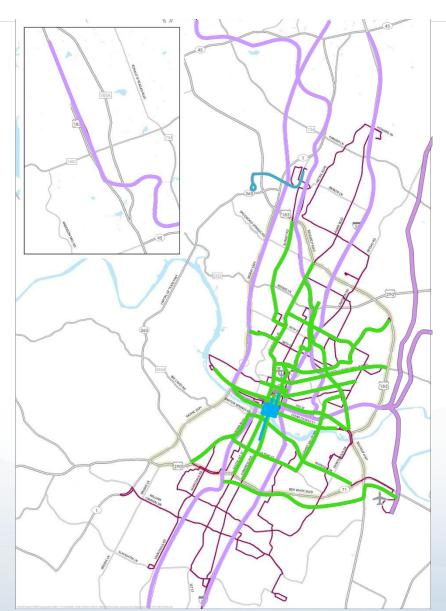
What is an Investment Corridor?

- Roadway or railroad corridor that can support high-capacity transit
- Higher cost and longer to implement (5-10 years)

Purpose:

Identify corridors studied for highcapacity transit <u>under previous local</u> <u>planning efforts</u>.

- Commuter Corridors
- -Connecter Corridors
- -Circulator Corridors





MetroRail Red Line

- -station upgrades
- grade crossing and signal improvements
- park-n-ride expansion
- MetroRapid 801/803
 - station upgrades
 - -transit priority lanes
 - intersection improvements
- MetroExpress
 - operating in North MoPac expresslanes
 - park-n-ride expansion
 - -transit priority access
- Mobility Hubs
 - transit centers and drop-off collection points









Investment Corridors

Potential routes for new high-capacity transit services

Commuters



Commuter

Connectors



Circulators

CENTRAL TEXAS Regional Mobility Authority





Enhancement Projects

Improve existing services

MetroRail



MetroRail

MetroRapid



MetroRapid

MetroExpress



MetroExpress

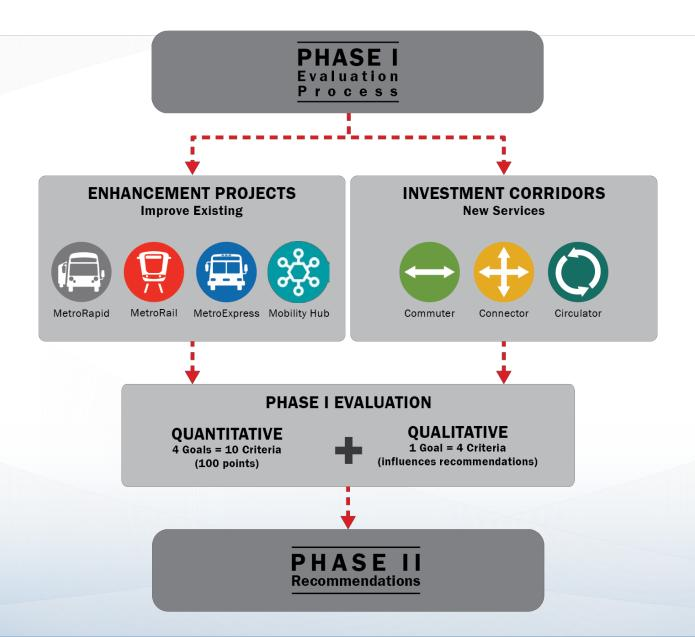
Mobility Hubs





PRELIMINARY PHASE 1 RESULTS





CENTRAL TEXAS

Regional Mobility Authority



14

MetroExpress

- Existing routes moving into managed lanes (i.e. North Mopac)
- New routes and park-andrides dependent on interlocal funding

Project Connect Express Corridors Round Rock Transit Center Tech Ridge Westgate Transit Center Short Range (1-2 years) New Construction Mid Range (3-5 years) Preliminary Enhanced Express







Phase 1



- Guadalupe/Lavaca transit signal priority
- Guadalupe/Lavaca extend existing transit priority lanes
- S 1st St priority treatments
- W MLK Jr Blvd (Guadalupe/ Lavaca) - intersection upgrades



- W 5th St & W Cesar Chavez, Mopac to Guadalupe
- MetroExpress US 183 Managed Lanes



 Rail station capacity projects



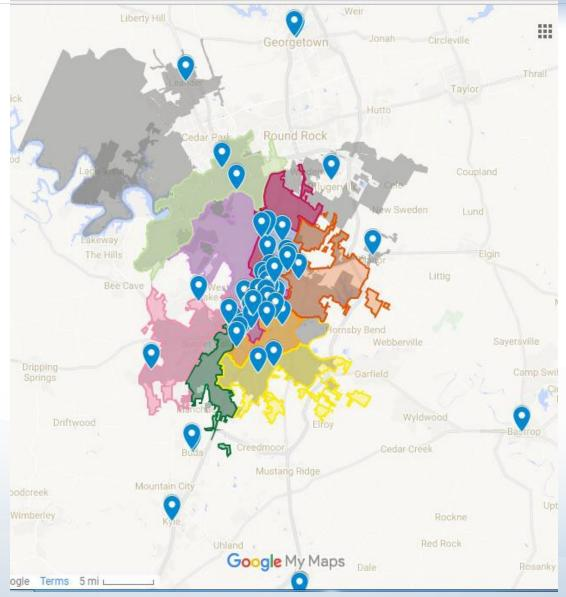
- W 4th St (Republic Square)
- W 4th Street
- North Lamar Transit Center
- W 4th St (DT MR Station)
- Leander Station
- Crestview
- Westgate



BUILDING CONSENSUS

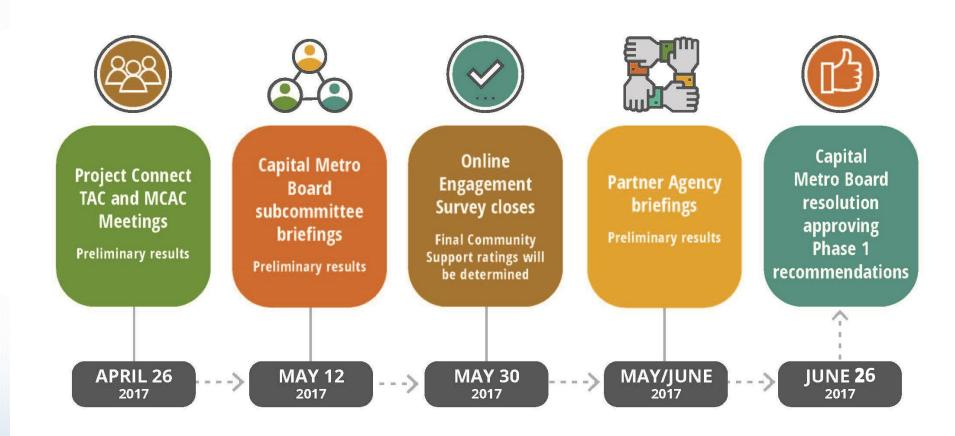


- 2,970 online surveys over three month period
- More than 2,000 people engaged through 80+ events in the region
- One-on-one meetings & stakeholder briefings are ongoing committments





Approval of Phase



CENTRAL . ____







CENTRA Regional Mot

Executive Session

Agenda Items #16-18

June 28, 2017



Regional Mobility Authority

Adjourn Meeting

Agenda Item #19

June 28, 2017



Regional Mobility Authority

